http://www.FloridaStateParks.org/MyakkaRiver http://www.FriendsofMyakkaRiver.org Printed on Recycled Paper Revised 1/2018

> Myakka River State Park 13208 S.R.72 Sarasota, FL 34241 (941) 361-6511

Lightning fires and fires initiated by rangers for park management are common. Be sure to occupy your designated site so you can be contacted in case of emergency.

Use campstoves when possible and keep campfires small. Do not cut down trees or limbs. Burn only downed and dead wood and practice minimum impact camping. Leave your campsite cleaner than you found it.

psires at each campground. Camp areas are located in oak hammocks or pine islands offering shade as well as beauty. Two campsites at each area (up to 8 persons) can be reserved up to 11 months in advance. Four campers may occupy a site with a maximum occupancy of 12 at a campground. Pets are not permitted at campgrounds. Allow sufficient time to reach your designated campsite by sunset or you may be turned away at the ranger station. Or you may be turned away at the ranger station.

There are six primitive campgrounds along the hiking trail, with three campsites at each campground. Camp areas are located

Backpacking

appropriate sturdy footwear.

Late fall, winter and early spring are ideal hiking seasons. Summer hiking, especially on the shadeless prairie, can be extremely hot and hikers should beware of heat exhaustion and stress. Insects may be a problem at any time. Trails are often flooded during rainy periods. Always carry water, a map and compass, cell phone, and wear

You can also hike, bike, or ride horses between the park and the Carlton Reserve (a Sarasota County park adjoining the south border of Myakka River State Park) via the Myakka Island Trail.

In addition to the Myakka Trail, there are many backcountry roads which crisscross the park. The horse trail is also open to hikers (marked with yellow blazes). You can combine portions of these trails and intersecting roads to form any desired hiking distance.

are indicated by square symbols.

cross trails are blue blazed. Two vertical blazes or a vertical blaze with a directional pointer indicate a sharp turn in the trail. Mileages on trails are indicated between dots. Mileages on roads

The Myakka Trail includes 38.9 miles of loop trails and is maintained by the Florida Trail Association. The Myakka Trail is identified by red vertical rectangles, or blazes, painted on trees or posts. Spur and



Hiking

watershed.

The Myakka Wild and Scenic Trails map is now available at the Ranger Station. The large color aerial photo depicts the park, the Carlton Reserve and other public lands within the Myakka River

to "get away from it all."

Best of all, Myakka offers relief from life's daily hassle and a chance

is famed for scenic vistas and abundant wildlife. Though many park visitors enjoy these natural wonders from an automobile, you can enhance your experience by venturing off the paved roads. There are miles of hiking trails and biking roads. Discover shady live oak/palm hammocks, sandy pine flatwoods, sunny dry prairies, and marshes teeming with life.



Welcome

Biking

Myakka offers cyclers an opportunity to explore a diverse Florida natural system. Seven miles of paved road wind through shady hammocks, along grassy marshes and the Upper Lake shore.

The North Drive often has less traffic than the Main Drive. The hiking trails and nature trail are limited to foot traffic.

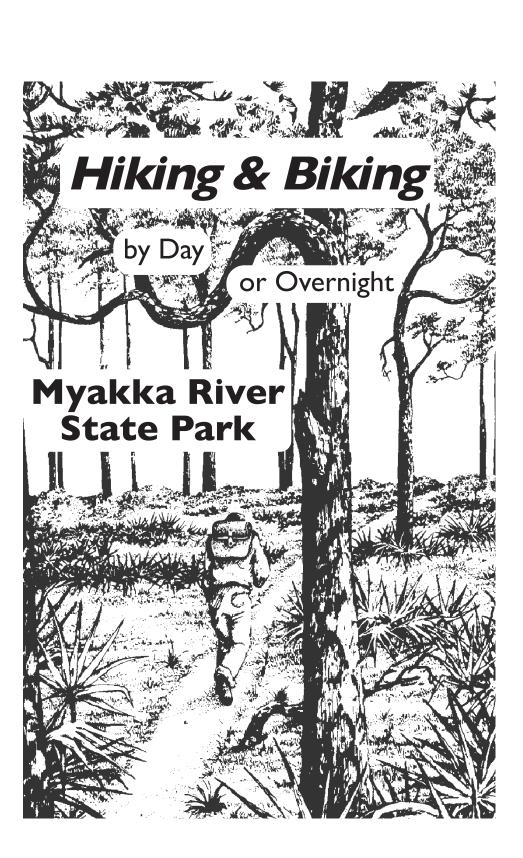
Bicycles are permitted on backcountry dirt roads north of S.R. 72 and also on the backcountry dirt roads south of S.R. 72, anywhere except the Wilderness Preserve, which is the shaded area. Some roads are hardpacked and grassed-over, others may be sandy, muddy, or dug up by feral pigs. Roads are often flooded in summer.

The Myakka Island Trail allows cyclers to travel between the park and the Carlton Reserve (Sarasota County park along the south border of Myakka River State Park). The trail begins at the north gate of MRSP. Though the north gate is only open weekends and state holidays, there is a walk-thru for hikers and bicyclists. Trail signs direct cyclers down the paved North Drive onto Fox's High Road, down All Weather Road, along S.R. 72, across the highway, through Myakka Prairie, and through the Carlton Reserve. The trail is 22 miles long. It is wise to call ahead and get information about trail conditions as trails may be tilled for firebreaks and are usually flooded in summer months.

Rental bikes, including tandems, are available from the concession. Helmets are provided for those 16 years and younger to comply with Florida law.

Primitive Camping by Bicycle

Three backcountry campgrounds are accessible by bike - Mossy Hammock, Bee Island and Oak Grove. Camping permits are required. Camp only in your designated campground. Please walk your bike if it is necessary to use a hiking trail to access a campground. The fee is \$5 per person per night.





of the park, pet owners are urged to use caution. Service campsites. Due to the presence of alligators in all waters behaved at all times. They are not permitted at the primitive animals are welcome in all areas and buildings of Pets must be kept on a six-foot, hand-held leash and well-

the park, as required by law.

deposit waste and replace soil to cover material If you pack it in, pack it out. Use the "cat" method for sanitation and food waste disposal. Dig an eight inch deep hole 6-8" wide away from trail and water; Howardi

Upper Myakka

High £0

Distances from trailhead to campgrounds:

Panther Point Bee Island

8.6 5.4

miles

5 hrs. 3 hrs. 2 hrs.

Ranch

House Rd

Rd

miles

miles

miles

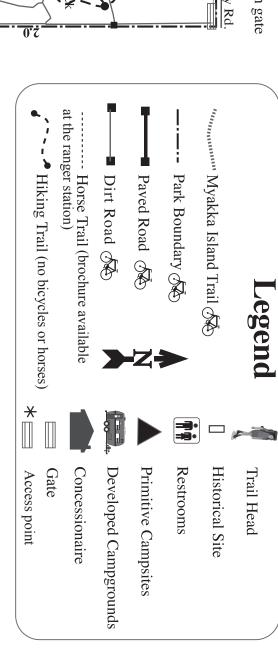
hrs.

miles

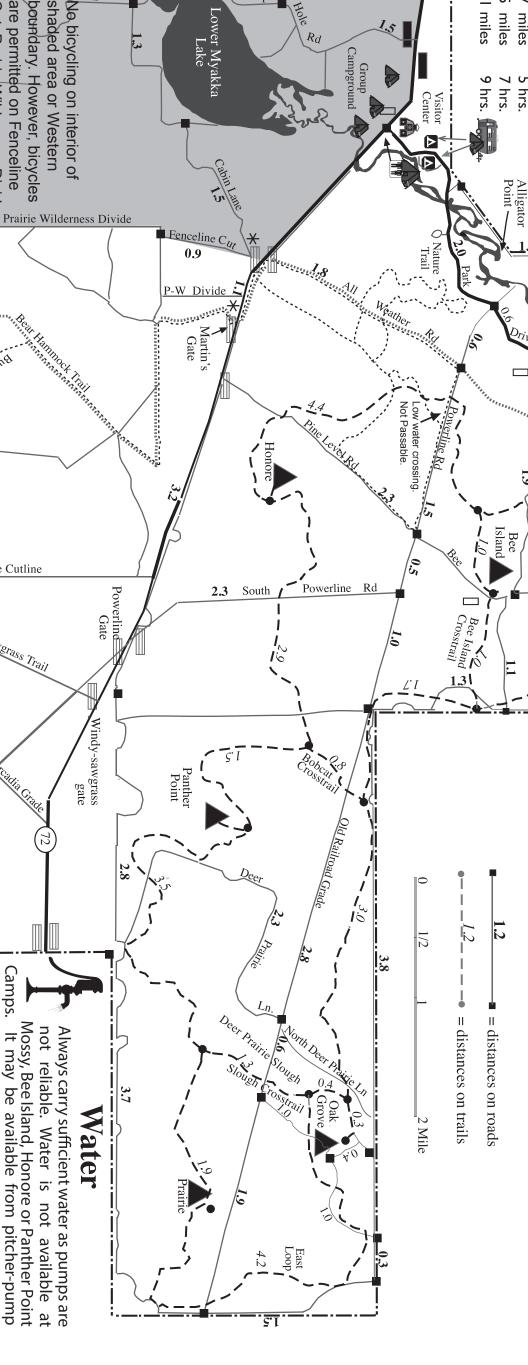
hrs. hrs.

Mossy Hammock

Oak Grove



areial photo depicts the park, River watershed. The Myakka Wild and Scenic Trails map is now available at the Ranger Station. The large color the Carleton Reserve and other public lands within the Myakka



Western Boundary

12

Lower Myakka

Deep

Southern Boundary

Old Fenceline Rd

and southern boundary.

continues in Carlton Reserve

LierT nneW

Myakka Island Trail

Prairie Cutline

Windy Sawgrass Trail

lease refill for next camper.

before use.

amps.

It may be available from pitcher-pump Mossy, Bee Island, Honore or Panther Point not reliable. Water is not available at Always carry sufficient water as pumps are

able is high. It must be treated, boiled or filtered wells at Oak Grove & Prairie Camps when water

water jugs are for priming pumps

are permitted on Fenceline Cut, Prairie Wilderness Divide

boundary. However, bicycles

shaded area or Western

(Permit required)

 R_d

Preserve

Campground Group Wilderness

.5

Þ